# (peditic

A Journey Through God's World

# Erica Made Designs, LLC - Terms of Use

All downloads on <u>www.confessionsofahomeschooler.com</u> and its contents are copyright © Erica Made Designs, LLC . All rights reserved.

### Personal Use Only:

**This document is provided to you for your own personal use.** Accordingly, you agree that you will not copy, reproduce, alter, modify, create derivative works, or publicly display an antent from my downloads, except for your own personal, non-commercial use.

You may post pictures of your family using my downloads on your person a provided to the Confessions of a Homeschooler (<a href="www.confessionsofahomeschooler.com">www.confessionsofahomeschooler.com</a>, eny altribu in the post.

**No Redistribution.** You may not reproduce, repackage, or redistribute the content essential downloads, in whole or in part, for any reason.

**No Commercial Use.** My downloads may not be used for commany not do any of the following: use the downloads to sell a poor service; use the download to increase traffic to your Web site for commany and seles.

Any use of the downloads that infringes upor intelle Jal propert, rights of Erica Made Designs, LLC, or that is for commercial purposes investigated, and the owner shall have the right to take appropriate civil and criminal legal.

### Modifications of Terms.

I shall have the right to modify the 15 his Agreen at at any time, which modification shall be effective immediately and shall report or or Agreements.

### You are more than welc/

- Save the files on your comparint of copies for yourself (or classroom) whenever you would like.
- Link directly to my site (or blog) to share my files with others.

### YOU MAY NOT:

- Host any of my files on your own or other sites.
- Alter or any on my files.
- re a profit: All files are for personal use only. You may NOT use my items for sale rint them off, laminate them and sell them to others.
- numbranit or sto e any resources on any other website or other form of electronic retrieval system
- All dc vnloads are copyright protected. Not to be distributed, transferred, or shared in any form.

If you have any questions please feel free to email me directly at <a href="mailto:erica@confessionsofahomeschooler.com">erica@confessionsofahomeschooler.com</a>, I will do my best to respond promptly.

# Expedition EARTH A Journey Through God's World

# **Getting Started:**

Expedition Earth is a geography unit study that covers 31 countries across the world. It is designed primarily for elementary level study

\*\* See page 4 for a list of resources needed \*

# Here are some of the topics included in this study:

- 7 Wonders of the World
- Introduction to Maps and Ge raphy
  - Ecosystems Study,
  - Geography Vocabular,
    - People & Pr
  - Christmas Aro'... 'orld
    - Childr h Like.
    - Anim hi-bouls
    - Animai ration
  - Say "'fello" in rguages
    - 5ood and 1
      - raft Activi
      - intry Songs
    - Fun A Ci. rafts and Games
    - un'ry a stinent Quizzes
- nini-L oks for each country
  - 'ca'e of Completion

## Additional activities for older students:

- Country Report
- Continent Report
  - Animal Report
- Ecosystem Report
- Children Like Me Report
  - Country Quizzes

## **Additional Reading:**

r suggest /isiting your local library or doing an internet search for countries that interest your child. Students can use these books during their free reading time for a more in depth study!

See Appendix for Additional Reading Resources

Copyright 2011 © Erica Made Designs LLC All rights reserved. No part of this publication may be copied or reproduced by any means, including but not limited to photocopy or electronic means.

# Resources

# **Prepare Core Resources:**

- Expedition Earth Student Workbook (Included in this curriculum.)
- Expedition Earth Animal Unit (FREE Animal Study by Country included in this curriculum.)
  - ⇒ Tracing Sentence Version Expedition Earth: Discovering God's Animals OR
  - ⇒ Blank Lines Version: Expedition Earth: Discovering God's Animals Lines
- <u>Usborne Encyclopedia of World Geography</u> by Usborne (Pub. Date January 2002) (Geography & weather Information) (Can substitute this with another world geography another world geography.)
- Country Review Cards: See Appendix
- Flag Stickers: See Appendix
- Hello Language Cards: See Appendix
- Passport: See Appendix
- Lap book folders: See Appendix
- Prayer Cards: See Appendix
- Vocabulary: Student Sheets and Definitions are located in pendix connected in pendix connecte
- World Wall Map, globe, or both (Any world wa!".
- 2 File Folders for World Lapbook (See Instructions in . ppendix vatch this <u>video tutorial</u> time stamp 7:14 to create the double laption
- 1 2" binder per student to store the stude heets.

# Extra Re

I highly suggest you visit your local rary each value and read aloud or encourage your kids to browse through the books value week. There is a list of additional reading suggestions in the appendix of this dozu. help give you ideas.

# Oction sources:

(These resources are referred riricular), however they are totally optional additions. If you are on a budget, we've listed topic each book covers so you can choose which would benefit your family most.

- Animal Habi by David M Silver and Patricia J. Wynne (Biome/animal habitat activities)
- "Children Jus" Book DK Fublishing (Children of the world)
- Geography Sc. arry Toxell (Country memorization songs)
- Me on the Map by seney (Intro to maps for kids ages 4-8 used in week 1 only)
- <u>Flag iskers</u> (This is a pre unted sticker book if you would like them, but there are printable flags in the appendix of this TM you can use for free!)

# \*dditional Geography Resources:

es are NOT required in this curriculum, but are great additional resources)

- Injent Hop Scotch by Maureen Spell (FREE)
- Earth From Above Arial Photos (FREE -This is really cool!)
- Eat Nort Way Around the World by Jamie Aramini (More Recipes from around the world)
- Highlights Secret Detectives! (Click on "clubs")
- How to make an Apple Pie and See the World by Marjorie Priceman
- Paper Dolls: FREE Paper Dolls from around the world
- Paper Toys: FREE fun resource for paper models
- The Adventure of Christmas by Lisa Whelchel (25 Advent Activity Ideas)
- There's a Map on my Lap Cat in the Hat Publishing

# Preparation Instructions:

# **Student Preparation:**

- 1. You will need a 2" 3-ring binder and one <u>set of 8 3-ring divider tabs</u> for each student. I suggest the kind with a pocket in the front so students can store their projects for that continent in the pocket.
- 2. You will need 2 file folders per student for the lapbook. See Instructions in the Appendix or watch this video tutorial time stamp 7:14 to create the double lapbook.

# **Printing Instructions:**

- 1. Print the Teacher's manual, and either place it in a 3-ring binder, control in spiral bound at your local office supply store. (This is optional, you may also to leave the teacher's manual on your computer for easy reference to linked it.
- 2. Print the Expedition Earth Student Workbook (one per student). Hole punch and pages to a 2" 3-ring binder.
- 3. Write the following titles on your divider tabs, and insert a between the set of continent worksheets. Labels in order: Asia, N. America, S. America, Oceana, The Poles, Vocabulary
- 4. Print the mini-animal books (1 copy per studer) the arguments and (1 copy total to add to your animal wall) from the Exp ition E in Animal wall included in the download. If you have older children, and so use the blank lines version, if you have younger ones use the traceable se version.
  - ⇒ Sentence Version Ex edition Ec rovering God's Animals OR
  - ⇒ Blank Lines Versior dition Ear overing God's Animals Lines
- 5. **Passport:** See Appendix ~ Print 1 pe and (Passport printout yields 2 passports.)
- 6. **Flag Stickers:** See Appendix ~ Print 1 rstudent, plus one copy to add to your wall map as you learn each converge (Youn, to laminate the wall poster flag copy.)
- 7. Lap book folders: See 'struc on how to create a world lapbook.
- 8. **Reports: & Quizzes:** See Apple of skip or use the extra quizzes and reports as needed depending on the ages a. "Il level of your students.
- 9. Prayer Cards: See Appendix ~ Print 8 copies to have 1 card per country
- 10. **Hello Langua**"ds: See Appendix ~ Optional: Print 1 copy total and add the cards to a bulletin board
- 11. Country Review C endix ~ Print 1 copy to review as a group
- 12. **Option al Animal Wall:** noose to make an animal wall to display the world animals, you need to crecie a 5'x +' area on your wall, and label with the animal classes provided in the download. Then you can add your animals as you learn about them.

### Crafts, Recipes, Etc.

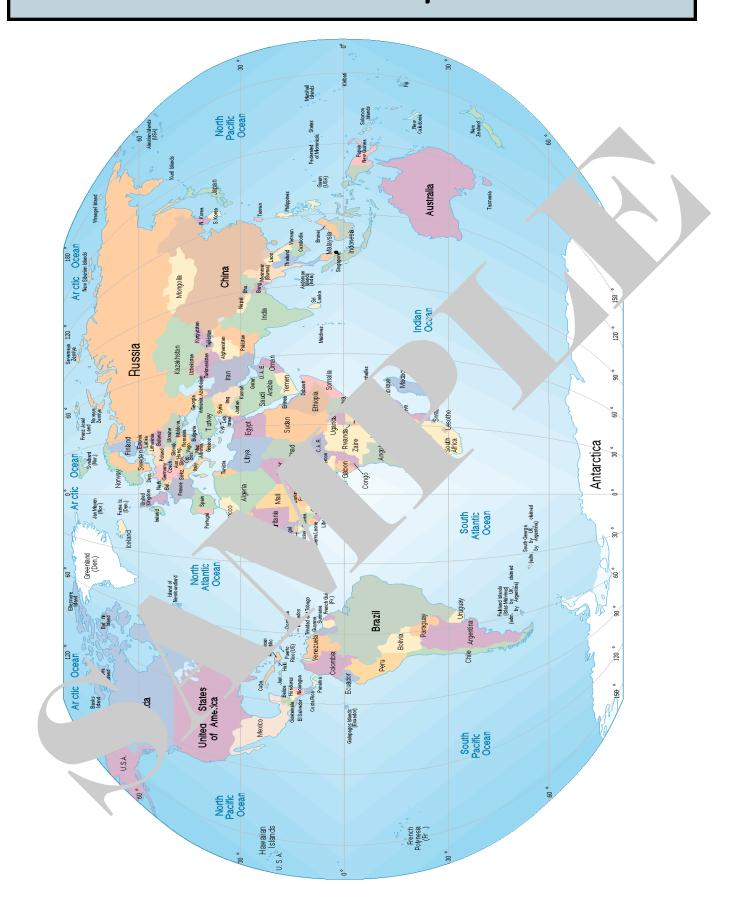
This conculum includes a ton of fun crafts, recipes, and projects to work on as you learn about each country. Don't let this overwhelm you. Scan through the crafts before starting and to en highlight or star the ones you think will benefit your family the most and just focus on those. Or if you're in for the challenge do them all! It's totally up to you.

To make this process easier, there is a supply list by country in the appendix of this manual. Print it out, then highlight the crafts you plan to do, and take it with you to the craft store! I suggest getting everything at once and that way you have it on hand when you come to each craft.

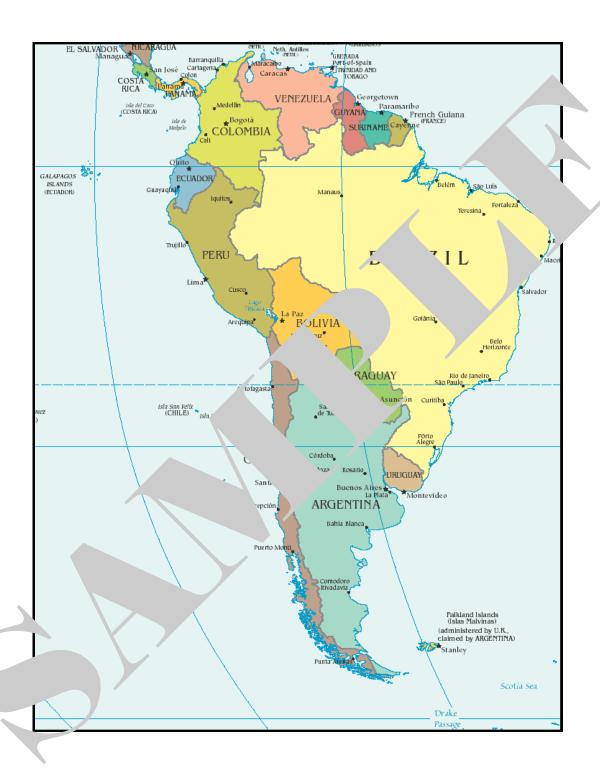
# **Table of Contents**

$\Rightarrow$	Resources List	4
$\Rightarrow$	Introduction to Geography	6
$\Rightarrow$	Asia	8
	• China	.10
	South Korea	.14
	• Japan	.17
	• India	.21
	• Israel	.24
	• Thailand	
$\Rightarrow$	Europe	. /32
	Russia	33
	United Kingdom	_
	• France	
	• Italy	
	Greece	.44
	Germany	47
	Netherlands (Holland)	<u>-</u> O
	• Spain	
$\Rightarrow$	North America	,
	• Canada	
	United States	
	• Mexico	
$\Rightarrow$	South America	
	Brazil     Venezuela	
	Venezuela	
	• Panama	
	• Peru	
	• Argentina  Africa	
$\Rightarrow$	<b>Africa</b> • South	
	• Ker,	
	Morocco     Nigeria	
	Egypt	
_	ο	. / I
<b>→</b>		
	4	
$\Rightarrow$	The Poles	
	• Antarctica	
	Tive Arctic	
	tma Around the World	
	ոսix	
	Student Binder Instructions	
	Passport & Flag Stickers	
	Lap Book Instructions	
	Reports (Continents, ecosystems, etc)	
	Country Quizzes	
	Hello Language Cards	
	Country Prayer Cards	
	Country Review Cards	
	Additional Reading By Country	85
	Craft Shopping List	90
	Convright © 2016 Frica Made Designs, LLC All Rights Reserved	

# World Map



# South America



# South America - Brazil

DAILY REVIEW: Review All Countries & Capitals Learned so far on World Map.

### Day 1:

- Stamp Passports with Flag Stickers and entry date
- Locate Country on Map & add Brazil flag to your wall map.
- Complete Mapping Activity (Student Workbook)
  - Capital: Brasilia
  - Population: 186,112,790 (approx.)
  - Language: Portuguese
  - Religion: Roman Catholic
  - Currency: Real
  - Government: Federal Republic
- Geography Songs CD: Song #21 South America Song
- Read Country Fun Facts (Following Page)
- Pray for lost people, Christians and missionaries serving in this country
- Say "Hello" in Portuguese: Oi (pronounced oy)
- Listen to your name in Portuguese: Google Translate (type and to) language), Thank You": obrigado

# <u>Day 2:</u>

- Pray for lost people, Christians and missionaries serv.

  his cour
- Pray for and Locate country on Map (review
- Read: Usborne Encyclopedia of World Grand Pg. 178-179 Rainforest Peoples, find Brazil Pg. 279 H5
- Geography Songs CD: Song #21 So, th Americ
- Learn Flag and color page for No<sup>2</sup> >k (Studen, 3k)
- Optional: "Animal Habitats": Pg.

### Day 3:

- Pray for and Locate count on Map (r fill out prayer card
- Read: Usborne Encyclo
   'orld Ge 19 Pg. 182 & 183 Brazil
- Vocabulary: Jungle, River,
- Animals from Brazil mini-book, and ify the animal cards on your animal wall.
- Activity: Make an anaconda using Piu, Joh or colorful Fimo clay

### Day 4:

- Pray for & lock try on Map eview)
- Read: Usborne \_\_\_\_\_\_ of World Geography Pg. 58-59 Rivers
- Learn more about Biggs at ational Geographic Kids
- Laph: 'Activity (Studen, Jorkbook)
- Flay soccer, don't lorget to call it futebol!
- Option Iren Yusi Like Me" Book Brazil
- sinforest Diorama (see Pg. 70) continue on Friday if needed

### Day

- Prov for & locate country on Map Quiz (See Appendix, do orally for younger ages)
- Crea a Posicard for this country (Student Workbook)
- Learn about the **2nd Wonder of the World**: Christ the Redeemer Statue in Rio de Janeiro, Brazil
- Stamp Passports with exit date

# Brazil - Fun Facts

- Brazil is larger than Japan, Spain, Italy, Portugal, Indonesia and South Africa
- Brazil produces the worlds best coffee.
- Brazil shares borders with every country except Chile and Ecuador
- Brazils longest beach is 7500km.
- The 1963 Pan American Games were held in Brazil. They also had the for fall player ever Edson Arantes dos Nascimento, known as "Pele". They exce v sports. They won 13 Olympic Medals between 1920 and 1972.
- One of the world's super foods, the Acai berry, is grown in Brazil. It has become, plan over the years and now if readily available in health food res and othe ruch's lops. The Brazilians have used this berry for 300 years to stay health oung. It is a great dietary food.
- Brasilia, the capital of Brazil is regarded as one of the world's best architects, Oscar Niemey design the city.
- Another of the interesting facts about Brazil 's seasons are opposite to those of the United States. As a result, July is cool or than Down. Moreover, Brazil's Amazon Basin receives approximately 7 feet rain only on the Property of the United States. As a result, July is cool or than Down. Moreover, Brazil's Amazon Basin receives approximately 7 feet rain only on the United States.
- Brazil's Amazon river is the second in ver in the world running about 4,000 miles (6,440 km) long.
- The average discharge the Antic Ocean by the Amazon River is approximately 175,000 cubic meters and, or between 1/5th and 1/6th of the total discharge into the oceans of all of the last rivers! This discharge is 4-5 times that of the Congo River, and of times that of the Mississippi River.
- A variety of trough the symmetry. Fruits are grown in the country. Fruits are grown in the country.
- The country is home to several unique animal species such as the spotted ocelot, caiman crocodii tapir and several other insects and reptiles. To add to Brazil fun facts, it is a most species of monkeys.
- Average rainfall across the whole Amazon basin is approximately 2300 mm (or 7.5 feet) annual. In some areas of the northwest portion of the Amazon basin, yearly rainfall can exceed 2000 mm (19.7 feet)!

# Brazil: Rainforest Diorama

# **Supplies:**

- 3 Shoe boxes or cardboard boxes the same size
- Green paint
- Paper towel tubes, or wrapping paper tubes
- Fake leaves (From craft store)
- Plastic Rainforest Animals (monkey, frogs, birds, snakes)
- Blue Play-doh
- Hot Glue Gun
- Pipe Cleaners, brown & green
- Pete moss material (from craft store)
- Colorful fake tropical flowers

# **Directions:**

- Paint shoe boxes green
- Glue boxes together and cut 2 holes big enough the ways paper roll through.



Glue on leaves and birds

**Canopy:** The canopy consists of the parts of net rees, it is full of insects, arachnids, birds, man, ponkeys, orangutans) reptiles, vineras, light prohids.

- Glue, or poke holes for p ines
- Glue on leaves and hang ann. vines
- Add tree frogs to this layer if you have em

Understory: The rv is a dar , cool environment that is under the leaves around. It contains short, leafy, mostly non-flowering shrubs,, vines etc. Anima and insects like beetles, lizards and small mammals. Larger animais such as jaguars spend a lot of time on branches surveying the area for prey.

Glue on larges ard insects

especially insects and arachnids (like tarantulas). The largest animal in the rainforest generally live here, including gorillas, anteaters, wild boars, jaguars and people.

- Using blue play-doh create river down center of floor
- Cover rest of bottom with Pete-moss
- Add in flowers, leaves and animals





# Appendix

•	Student Binder Instructions	11
•	Passport	`18
•	Flag Stickers	
•	Lap Book Instructions	126
•	Reports and Quizzes  Continent Report  Country Report  Animal Report  Ecosystem Report  Children Like Me Re  Country Quizzes	8 129 .130 .131 .132 133
•	Hello Languages 「 ards	170
•	Country Praver Cards.	175
•	Country	176
•	Additional Reading b, puntry	186
•	nping List	191
•	Bibliogra.	196

# Expedition Earth Binder

# Supplies:

(One set each per student):

2" Binder

(I prefer the kind with clear plastic covering so you can put your binder cover printout into the front and spine.)

 8 (sort by continent) OR 31 (sort by country) Binder Dividers with Tabs (see Student workbook for printable divider tabs)

# **Assembling Student Binder:**

- 2. Cut them out and slide them into the clear plastic on the front and of the binder.
- 3. Put the Divider tabs into each binder and slide ontinent of our ry names into each tab in order.
- 4. As you work through the countries place any work for each country behind its divider tab.
- 5. Glue animal mini-books and A Journ by The Learnine ini-books to each countries divider page, or croad a larest countries ap-book and add the mini-books to it as you go.



# Tips:

I also make a binder for myself. After printing the curriculum, I separate the vy confinent in my binder so everything is ready when teaching.

independent crafts and recipes in this curriculum. You can get them as you go, or all at once so they're on hand.

There is a complete Craft Shopping List at the end of this document.

# Passport Flag Stickers



# Expedition Earth Lap Book Instruction

As you journey through Expedition Earth, you will be creating a mini-book for each country you study. As they are completed, you can add them to your World Lap Book Activity so at the end you'll have a wonderful souvenir for all your travels!


# **Supplies Needed:**

- 2 file folders
- Glue
- Lap Book Cover Page, Continent Titles and mini-books (see Student Workbook)
- Scissors.

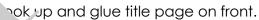
### **Directions:**


1. Fold each side of the file folders in so they meet in the center. Do this to be our file folders.





2. Glue matching sides together with g' = stick. For







3. Arrange Continent Tirles on Lap Book so there is adequate room for completed mini-books. You can arrange yours any way you see fit, here is an example:





Certificate of Completion

\_has cr\_\_\_,ete\_\_xpedition Earth!



Copyright © 2011 Erica Made Designs, LLC All Rights Reserved.